## Proposed Amendments to the PfE Policies Map compared to the submitted PfE policies map SD2

The role of the policies map is to illustrate geographically the application of policies in the plan. This document illustrates the proposed changes to what is shown on the submission policies map (<u>SD2</u>), consequential upon the Main Modifications.

The table below describes each policies map change and each entry in the table has a corresponding map, detailing the changes proposed to the policies map. The maps illustrate the changes from the submission policies map. Please note policy numbers referred to in this document relate to those as set out in the Submission version of the Plan (SD1) and where reference is made to the Green Belt 2023, this refers to the PfE Green Belt boundary as proposed for adoption.

Table of proposed changes to the policies map

	psed changes to the policies map	,
Policy Map Change Ref	Policy Map Change	Reason
PMC1	Amend the Policies Map to make it clear that the area of Peak District National Park, lying within Oldham, is excluded from the jurisdiction of the PfE Plan.	To clarify that part of Oldham Borough is within the Peak District National Park and that that area is not subject to policies in the Plan but rather subject to the Peak District National Park development plan.
PMC2	JPA1.2 Simister and Bowlee Amend the policies map to show a single allocation boundary for JPA1.2 Northern Gateway Simister and Bowlee	To provide clarity and ensure effectiveness of the policies map
PMC3	JPA3.2 Timperley Wedge Amend the proposed Green Belt boundary on the policies map, reflecting changes made to JPA3.2 to retain an SBI in the Green Belt	To provide clarity and ensure effectiveness of the policies map
PMC4	JPA7 Elton Reservoir Amend the policies map to reflect the proposed change to the boundary of the retained Green Belt within JPA7	To clarify, ensuring that the whole of Elton Goyt SBI is within the Green Belt and ensure effectiveness of the policies map
PMC5	JPA10 Global Logistics Delete JPA10 from the policies map	To reflect the removal of allocation JPA10 and to ensure effectiveness of the policies map
PMC6	JPA14 Broadbent Moss Amend the policies map to reflect proposed change to the boundary of the Green Belt and to show a single allocation boundary for JPA14 Broadbent Moss	To ensure effectiveness of the policies map
PMC7	JPA18 South of Rosary Road Amend the policies map to reflect proposed change to the boundary of the Green Belt	To ensure effectiveness of the policies map

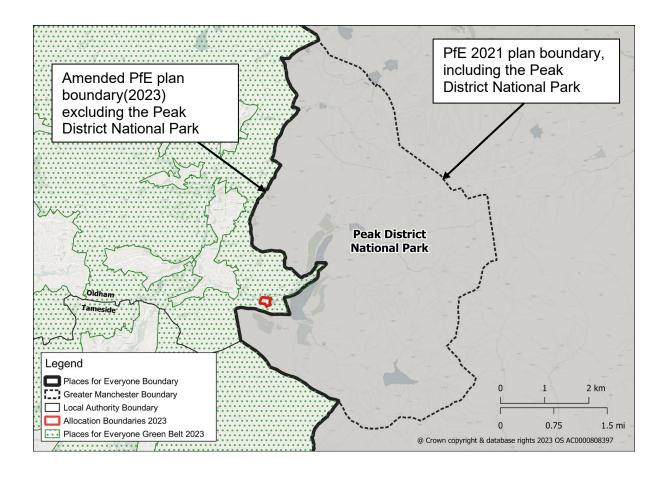
Policy Map Change Ref	Policy Map Change	Reason
PMC8	JPA26 Hazlehurst Farm	To ensure effectiveness of the policies
	Amend the policies map to reflect proposed change to the allocation boundary	map
PMC9	JPA28 North of Irlam Station	To reflect the removal of allocation JPA28
	Delete JPA28 from the policies map	and to ensure effectiveness of the policies map
PMC10	JPA32 South of Hyde	To provide clarity and ensure
	Amend the proposed Green Belt boundary and allocation	effectiveness of the policies map
	boundary on the policies map to retain an SBI in the Green Belt	
PMC11	GBA1 Ditchers Farm, Westhoughton	To reflect the removal of the Green Belt
	Delete Green Belt Addition GBA1 from the policies map and	Addition from the plan and to ensure
	amend the Green Belt boundary accordingly	effectiveness of the policies map
PMC12	GBA2 Horwich Golf Club / Knowles Farm	To reflect the amended boundary of the
	Amend the policies map to amend the Green Belt Addition	Green Belt Addition
	GBA2 boundary and the Green Belt boundary	
PMC13	GBA3 Pigs Lea Brook 1	To reflect the removal of the Green Belt
	Delete Green Belt Addition GBA3 from the policies map and	Addition from the plan and to ensure
	amend the Green Belt boundary accordingly	effectiveness of the policies map
PMC14	GBA4 North of Nuttall Park	To reflect the removal of the Green Belt
	Delete Green Belt Addition GBA4 from the policies map and	Addition from the plan and to ensure
	amend the Green Belt boundary accordingly	effectiveness of the policies map
PMC15	GBA6 Hollins Brook	To reflect the removal of the Green Belt
	Delete Green Belt Addition GBA6 from the policies map and	Addition from the plan and to ensure
	amend the Green Belt boundary accordingly	effectiveness of the policies map
PMC16	GBA7 Off New Road, Radcliffe	To reflect the removal of the Green Belt
	Delete Green Belt Addition GBA7 from the policies map and	Addition from the plan and to ensure
	amend the Green Belt boundary accordingly	effectiveness of the policies map

Policy Map Change Ref	Policy Map Change	Reason
PMC17	GBA8 Hollins Brow	To reflect the removal of the Green Belt
	Delete Green Belt Addition GBA8 from the policies map and	Addition from the plan and to ensure
	amend the Green Belt boundary accordingly	effectiveness of the policies map
PMC18	GBA9 Hollybank Street, Radcliffe	To reflect the removal of the Green Belt
	Delete Green Belt Addition GBA9 from the policies map and	Addition from the plan and to ensure
	amend the Green Belt boundary accordingly	effectiveness of the policies map
PMC19	GBA10 Crow Lumb Wood	To reflect the removal of the Green Belt
	Delete Green Belt Addition GBA10 from the policies map and	Addition from the plan and to ensure
	amend the Green Belt boundary accordingly	effectiveness of the policies map
PMC20	GBA11 Nuttall West, Ramsbottom	To reflect the removal of the Green Belt
	Delete Green Belt Addition GBA11 from the policies map and	Addition from the plan and to ensure
	amend the Green Belt boundary accordingly	effectiveness of the policies map
PMC21	GBA13 Nuttall East, Ramsbottom	To reflect the removal of the Green Belt
	Delete Green Belt Addition GBA13 from the policies map and	Addition from the plan and to ensure
	amend the Green Belt boundary accordingly	effectiveness of the policies map
PMC22	GBA15 Broad Hey Wood North	To reflect the removal of the Green Belt
	Delete Green Belt Addition GBA15 from the policies map and	Addition from the plan and to ensure
	amend the Green Belt boundary accordingly	effectiveness of the policies map
PMC23	GBA16 Lower Hinds	To reflect the removal of the Green Belt
	Delete Green Belt Addition GBA16 from the policies map and	Addition from the plan and to ensure
	amend the Green Belt boundary accordingly	effectiveness of the policies map
PMC24	GBA17 Land behind Denshaw Village Hall	To reflect the removal of the Green Belt
	Delete Green Belt Addition GBA17 from the policies map and	Addition from the plan and to ensure
	amend the Green Belt boundary accordingly	effectiveness of the policies map
PMC25	GBA18 Land within the Roch Valley, Smallbridge	To reflect the removal of the Green Belt
	Delete Green Belt Addition GBA18 from the policies map and	Addition from the plan and to ensure
	amend the Green Belt boundary accordingly	effectiveness of the policies map.

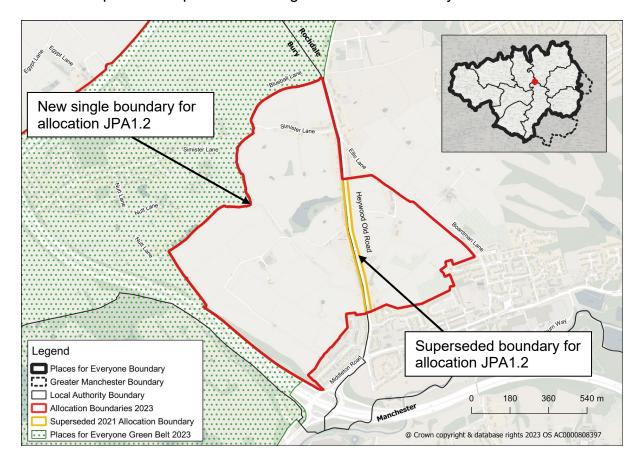
Policy Map Change Ref	Policy Map Change	Reason
PMC26	GBA20 Land at Firgrove Playing Fields, Rochdale	To reflect the removal of the Green Belt
	Delete Green Belt Addition GBA20 from the policies map and	Addition from the plan and to ensure
	amend the Green Belt boundary accordingly	effectiveness of the policies map
PMC27	GBA21 Land between railway line and Rochdale Canal,	To reflect the removal of the Green Belt
	Littleborough	Addition from the plan and to ensure
	Delete Green Belt Addition GBA21 from the policies map and	effectiveness of the policies map
	amend the Green Belt boundary accordingly	
PMC28	GBA22 Land north of St Andrew's Church, Dearnley	To reflect the removal of the Green Belt
	Delete Green Belt Addition GBA22 from the policies map and	Addition from the plan and to ensure
	amend the Green Belt boundary accordingly	effectiveness of the policies map
PMC29	GBA23 Land at Townhouse Brook, Littleborough	To reflect the removal of the Green Belt
	Delete Green Belt Addition GBA23 from the policies map and	Addition from the plan and to ensure
	amend the Green Belt boundary accordingly	effectiveness of the policies map
PMC30	GBA24 Land north of Shore, Littleborough	To reflect the removal of the Green Belt
	Delete Green Belt Addition GBA24 from the policies map and	Addition from the plan and to ensure
	amend the Green Belt boundary accordingly	effectiveness of the policies map
PMC31	GBA27 West Salford Greenway	To reflect the removal of the Green Belt
	Delete Green Belt Addition GBA27 from the policies map and	Addition from the plan and to ensure
	amend the Green Belt boundary accordingly	effectiveness of the policies map
PMC32	GBA30 Blackleach Country Park	To reflect the removal of the Green Belt
	Delete Green Belt Addition GBA30 from the policies map and	Addition from the plan and to ensure
	amend the Green Belt boundary accordingly	effectiveness of the policies map
PMC33	GBA33 Ridge Hill Lane, Ridge Hill, Stalybridge	To reflect the removal of the Green Belt
	Delete Green Belt Addition GBA33 from the policies map and	Addition from the plan and to ensure
	amend the Green Belt boundary accordingly	effectiveness of the policies map
PMC34	GBA36 Yew Tree Land, Dukinfield	To reflect the removal of the Green Belt
	Delete Green Belt Addition GBA36 from the policies map and	Addition from the plan and to ensure
	amend the Green Belt boundary accordingly	effectiveness of the policies map

Policy Map Change Ref	Policy Map Change	Reason
PMC35	GBA38 Ardenfield, Haughton Green, Denton	To reflect the removal of the Green Belt
	Delete Green Belt Addition GBA38 from the policies map and	Addition from the plan and to ensure
	amend the Green Belt boundary accordingly	effectiveness of the policies map
PMC36	GBA42 Horses Field, Danebank, Denton	To reflect the removal of the Green Belt
	Delete Green Belt Addition GBA42 from the policies map and	Addition from the plan and to ensure
	amend the Green Belt boundary accordingly	effectiveness of the policies map
PMC37	GBA45 Pennington FC Pitches, Howe Bridge, Atherton	To reflect the removal of the Green Belt
	Delete Green Belt Addition GBA45 from the policies map and	Addition from the plan and to ensure
	amend the Green Belt boundary accordingly	effectiveness of the policies map
PMC38	GBA46 Hope Carr Nature Reserve, Leigh	To reflect the removal of the Green Belt
	Delete Green Belt Addition GBA46 from the policies map and	Addition from the plan and to ensure
	amend the Green Belt boundary accordingly	effectiveness of the policies map
PMC39	GBA47 Crow Orchard Road, Standish	To reflect the removal of the Green Belt
	Delete Green Belt Addition GBA47 from the policies map and	Addition from the plan and to ensure
	amend the Green Belt boundary accordingly	effectiveness of the policies map
PMC40	GBA48 North Bradley Lane, Standish	To reflect the removal of the Green Belt
	Delete Green Belt Addition GBA48 from the policies map and	Addition from the plan and to ensure
	amend the Green Belt boundary accordingly	effectiveness of the policies map
PMC41	GBA49 Coppull Lane, Wigan	To reflect the removal of the Green Belt
	Delete Green Belt Addition GBA49 from the policies map and	Addition from the plan and to ensure
	amend the Green Belt boundary accordingly	effectiveness of the policies map

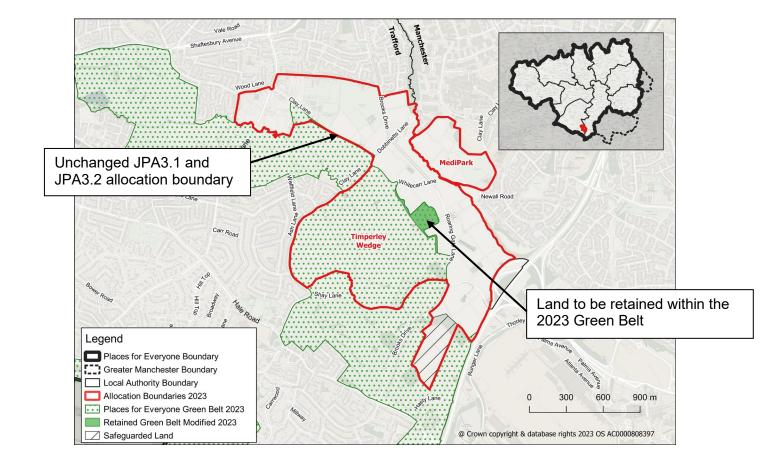
Map PMC1
Amend the Policies Map to make it clear that the area of Peak District National Park, lying within Oldham, is excluded from the jurisdiction of the PfE Plan, no consequential changes have been made to the Green Belt boundary.



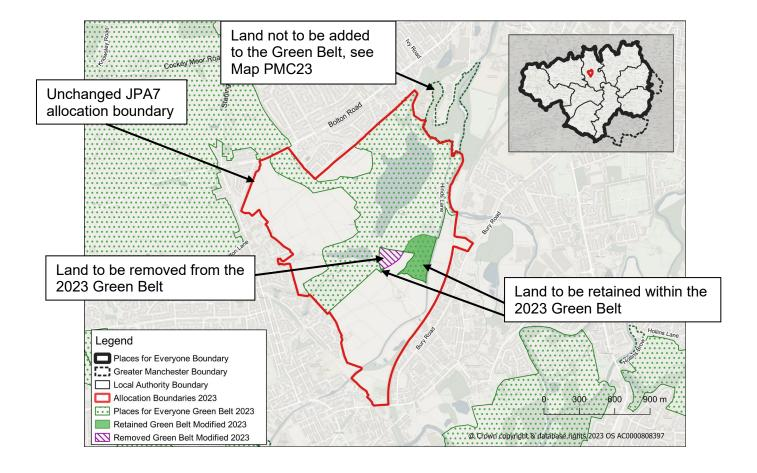
Map PMC2 JPA1.2 – Northern Gateway Simister and Bowlee Amend the policies map to show a single allocation boundary



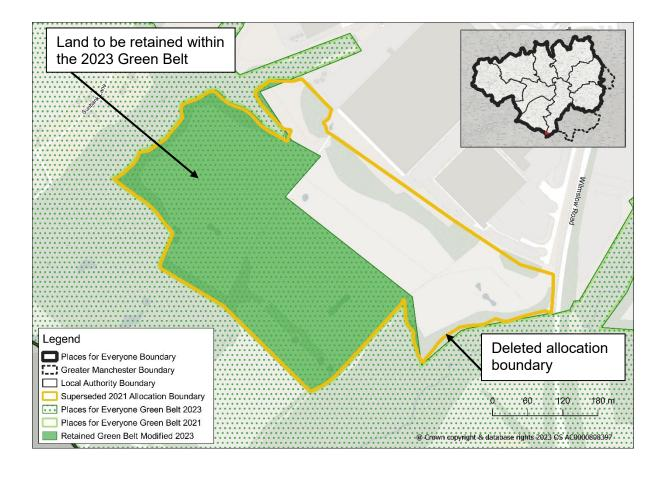
Map PMC3 JPA3.2 - Amend the proposed Green Belt boundary on the policies map to retain an SBI in the Green Belt in JPA3.2



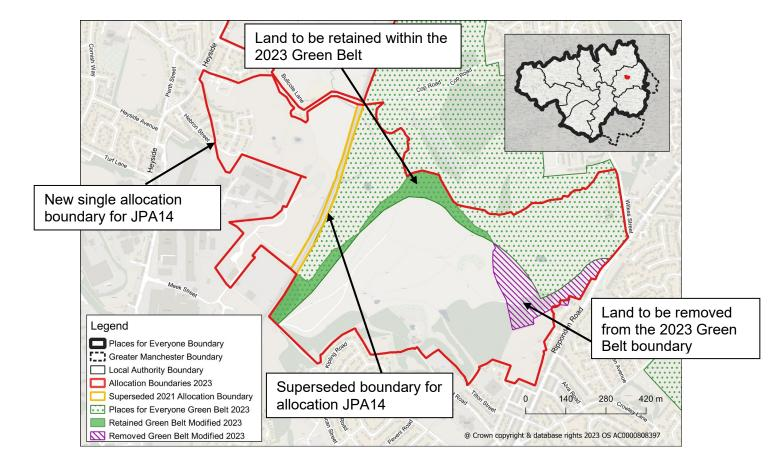
Map PMC4
JPA7 – Elton Reservoir
Amend the policies map to reflect proposed change to the boundary of the retained
Green Belt within allocation JPA7



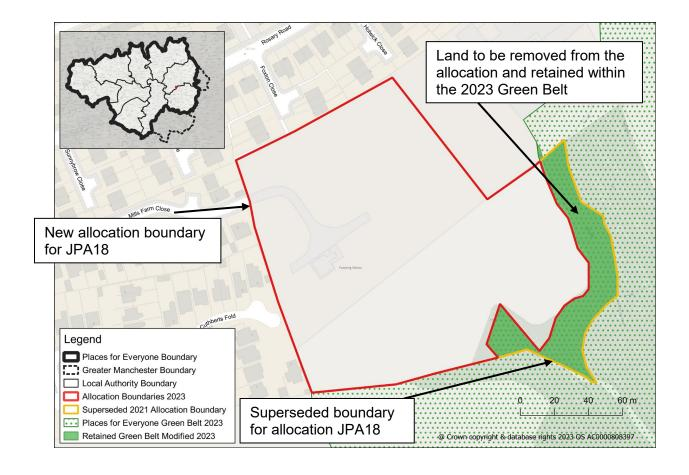
Map PMC5 JPA10 – Global Logistics. Amend the policies map to delete allocation JPA10 and revert the Green Belt boundary to that currently adopted



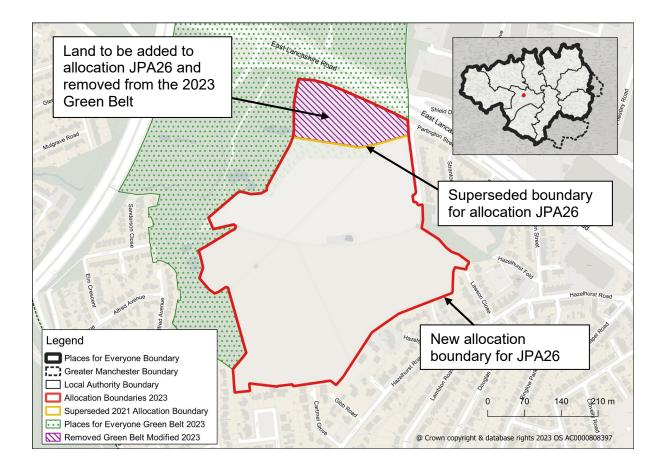
Map PMC6 JPA14 – Broadbent Moss Amend the policies map to reflect proposed change to the boundary of the Green Belt



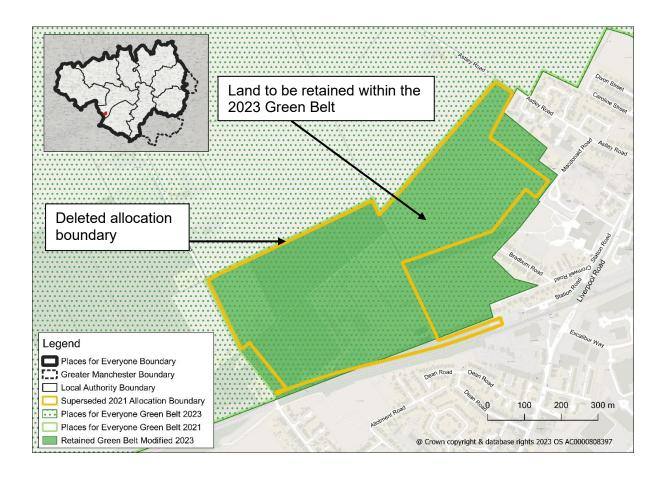
Map PMC7 JPA18 – Land at Rosary Road Amend the policies map to reflect proposed change to the boundary of the Green Belt



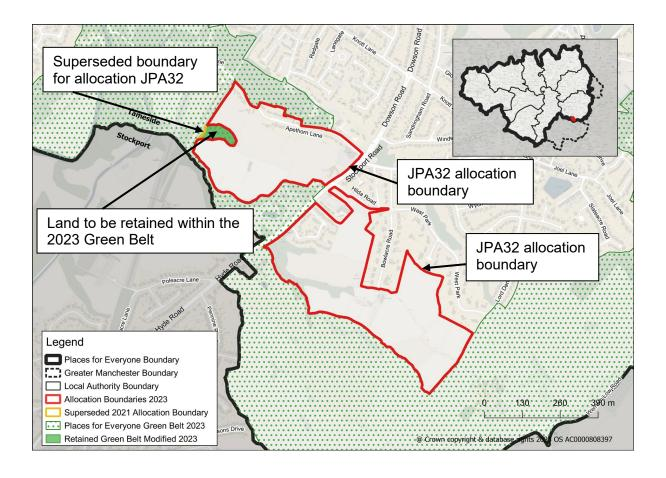
Map PMC8
JPA26 – Land at Hazelhurst Farm, Salford
Amend the policies map to reflect proposed change to the allocation and Green Belt boundaries



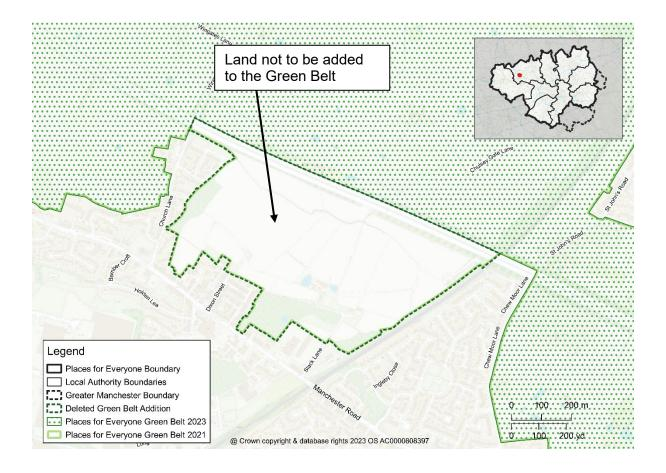
Map PMC9
JPA28 – North of Irlam Station
Amend the policies map to delete allocation JPA28 and revert the Green Belt boundary to that currently adopted



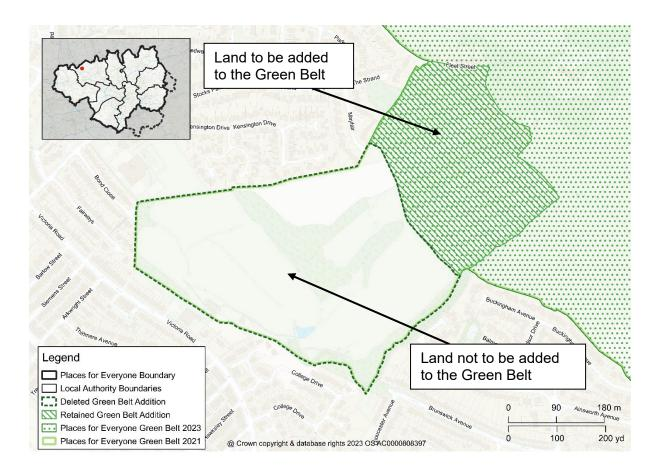
Map PMC10 JPA32 – South of Hyde, Tameside Amend the policies map to reflect proposed change to the allocation and Green Belt boundaries



Map PMC11 GBA1 Ditchers Farm, Westhoughton Delete Green Belt Addition GBA1 from the policies map and amend the Green Belt boundary accordingly



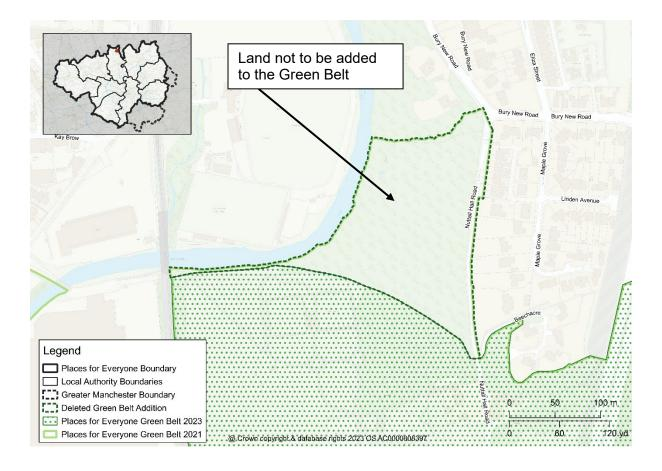
Map PMC12 GBA2 Horwich Golf Club / Knowles Farm Amend the policies map to amend the Green Belt Addition GBA2 boundary and the Green Belt boundary



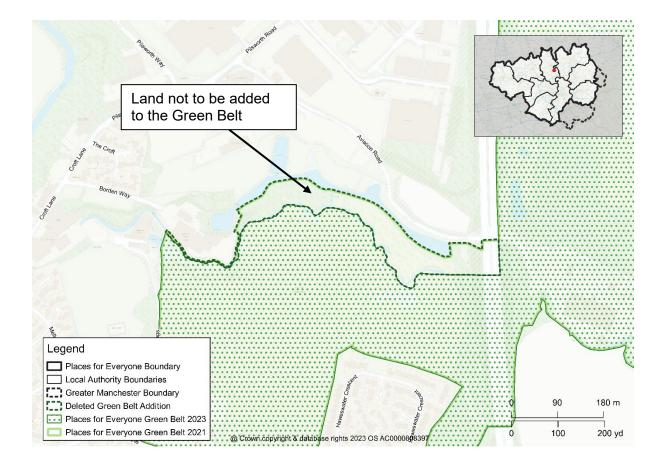
Map PMC13 GBA3 Pigs Lea Brook 1 Delete Green Belt Addition GBA3 from the policies map and amend the Green Belt boundary accordingly



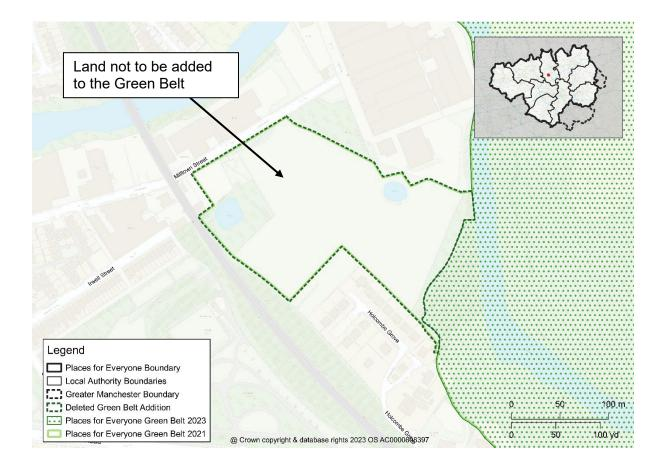
Map PMC14
GBA4 North of Nuttall Park
Delete Green Belt Addition GBA4 from the policies map and amend the Green Belt boundary accordingly



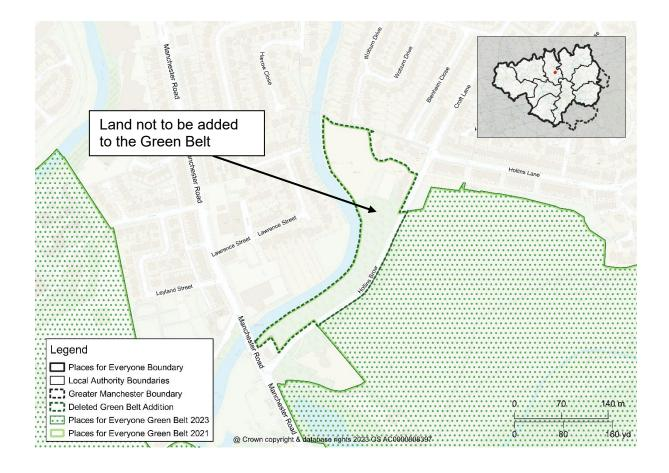
Map PMC15 GBA6 Hollins Brook Delete Green Belt Addition GBA6 from the policies map and amend the Green Belt boundary accordingly



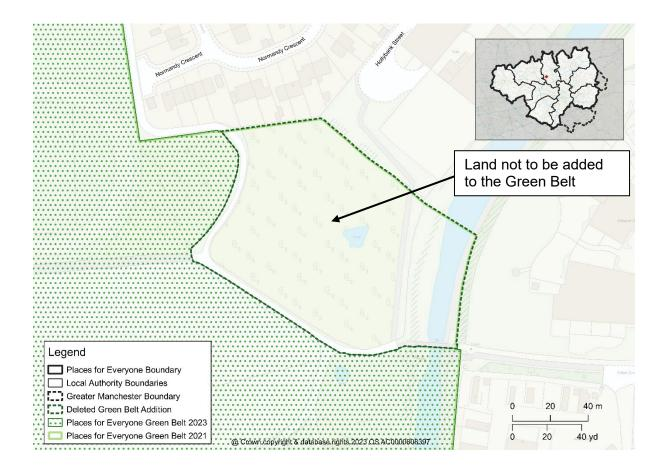
Map PMC16 GBA7 Off New Road, Radcliffe Delete Green Belt Addition GBA7 from the policies map and amend the Green Belt boundary accordingly



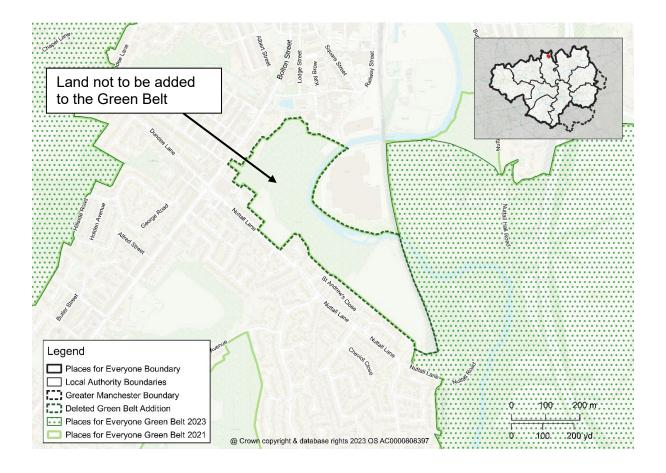
Map PMC17 GBA8 Hollins Brow Delete Green Belt Addition GBA8 from the policies map and amend the Green Belt boundary accordingly



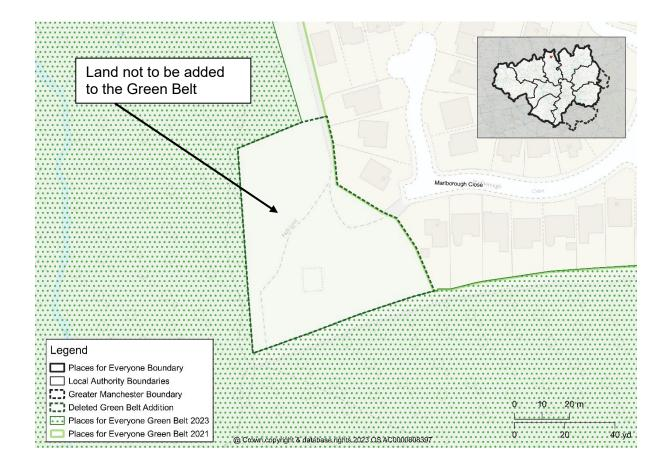
Map PMC18 GBA9 Hollybank Street, Radcliffe Delete Green Belt Addition GBA9 from the policies map and amend the Green Belt boundary accordingly



Map PMC19
GBA10 Crow Lumb Wood
Delete Green Belt Addition GBA10 from the policies map and amend the Green Belt boundary accordingly



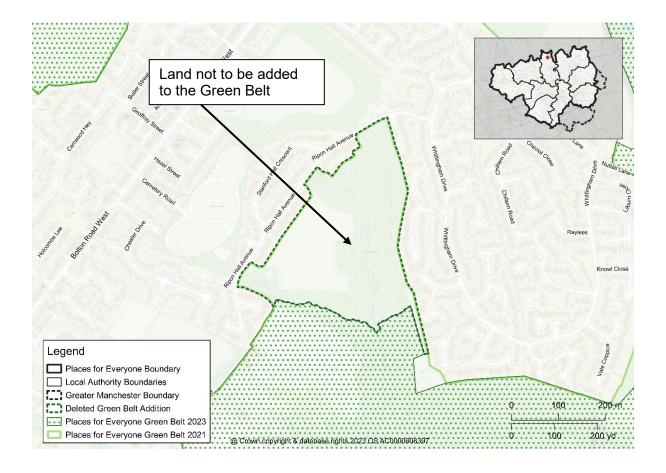
Map PMC20 GBA11 Nuttall West, Ramsbottom Delete Green Belt Addition GBA11 from the policies map and amend the Green Belt boundary accordingly



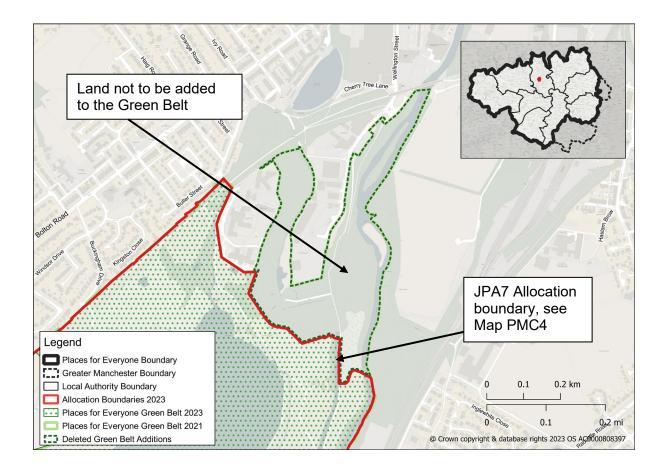
Map PMC21 GBA13 Nuttall East, Ramsbottom Delete Green Belt Addition GBA13 from the policies map and amend the Green Belt boundary accordingly



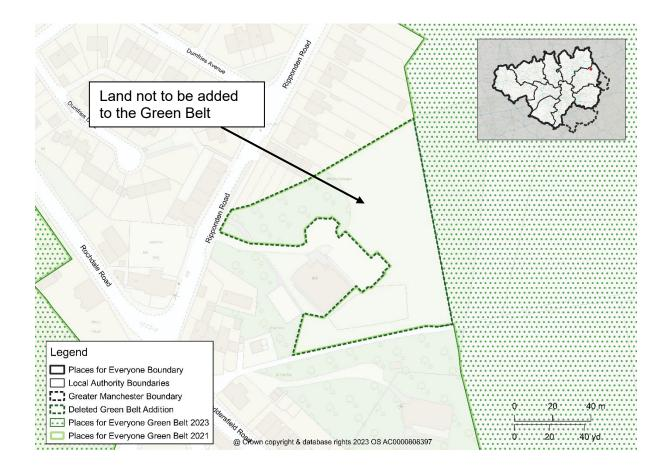
Map PMC22 GBA15 Broad Hey Wood North Delete Green Belt Addition GBA15 from the policies map and amend the Green Belt boundary accordingly



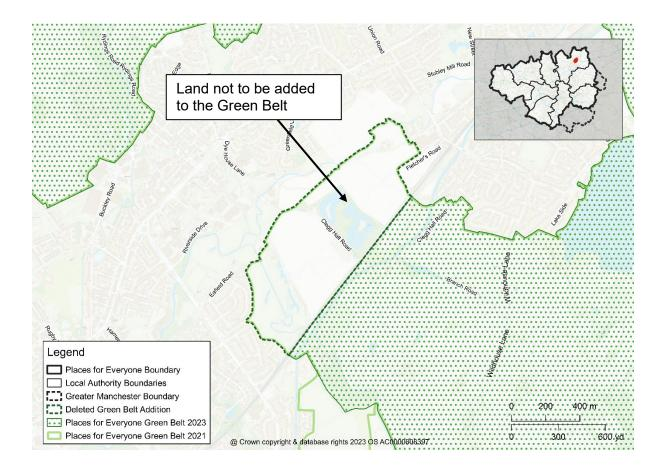
Map PMC23 GBA16 Lower Hinds Delete Green Belt Addition GBA16 from the policies map and amend the Green Belt boundary accordingly



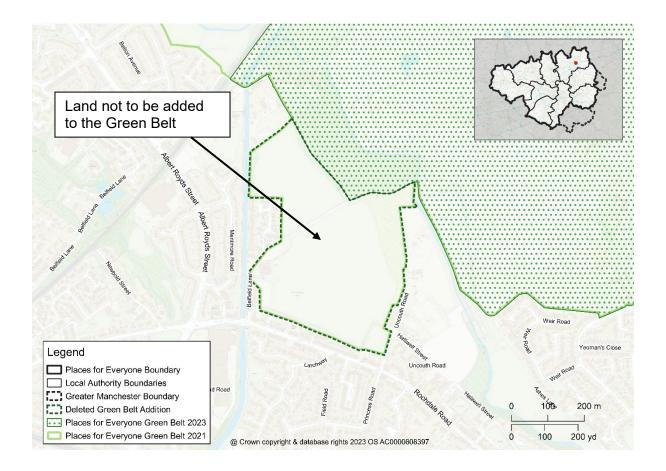
Map PMC24
GBA17 Land behind Denshaw Village Hall
Delete Green Belt Addition GBA17 from the policies map and amend the Green Belt
boundary accordingly



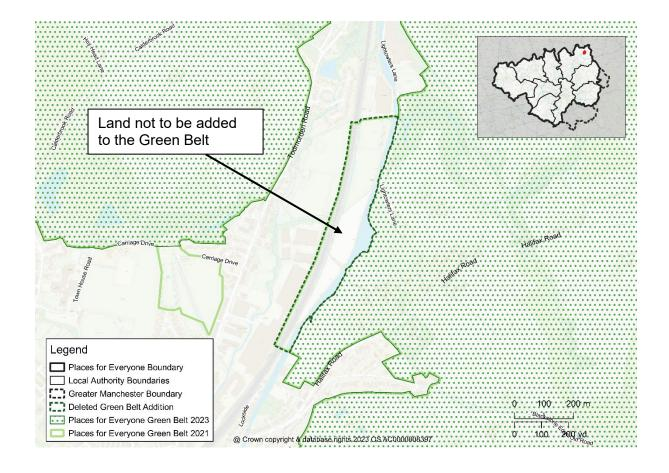
Map PMC25
GBA18 Land within the Roch Valley, Smallbridge
Delete Green Belt Addition GBA18 from the policies map and amend the Green Belt boundary accordingly



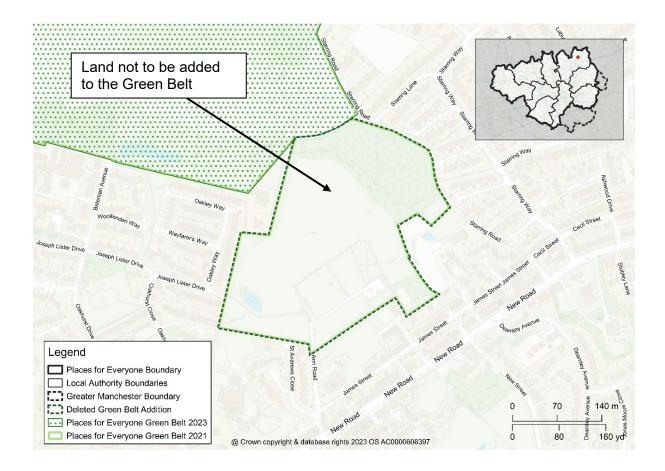
Map PMC26
GBA20 Land at Firgrove Playing Fields, Rochdale
Delete Green Belt Addition GBA20 from the policies map and amend the Green Belt boundary accordingly



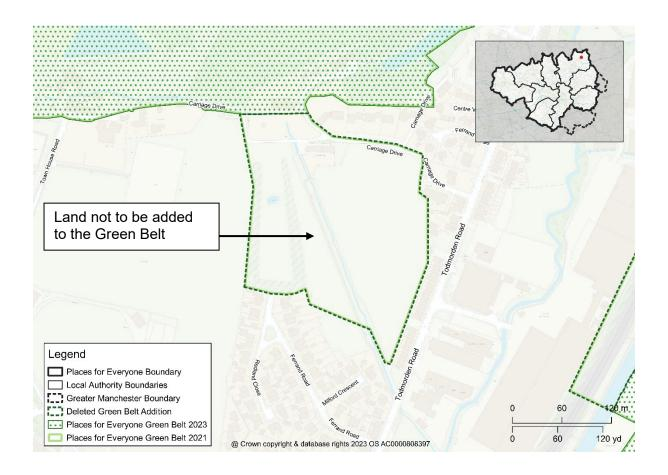
Map PMC27 GBA21 Land between railway line and Rochdale Canal, Littleborough Delete Green Belt Addition GBA21 from the policies map and amend the Green Belt boundary accordingly



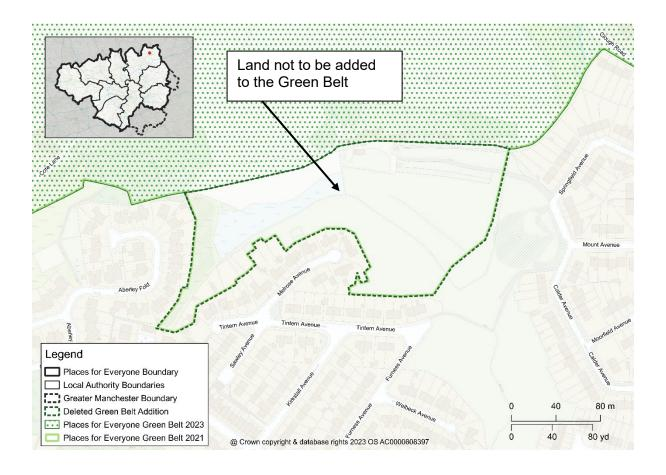
Map PMC28
GBA22 Land north of St Andrew's Church, Dearnley
Delete Green Belt Addition GBA22 from the policies map and amend the Green Belt boundary accordingly



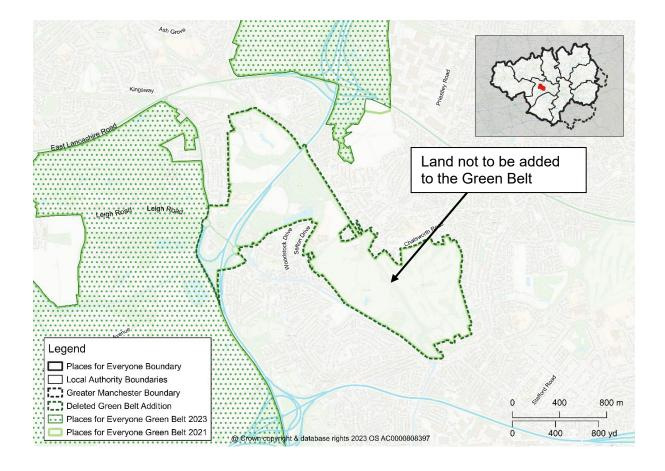
Map PMC29
GBA23 Land at Townhouse Brook, Littleborough
Delete Green Belt Addition GBA23 from the policies map and amend the Green Belt boundary accordingly



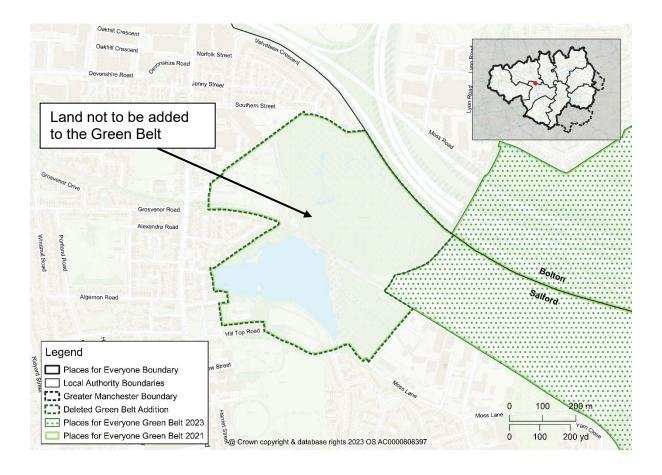
Map PMC30 GBA24 Land north of Shore, Littleborough Delete Green Belt Addition GBA24 from the policies map and amend the Green Belt boundary accordingly



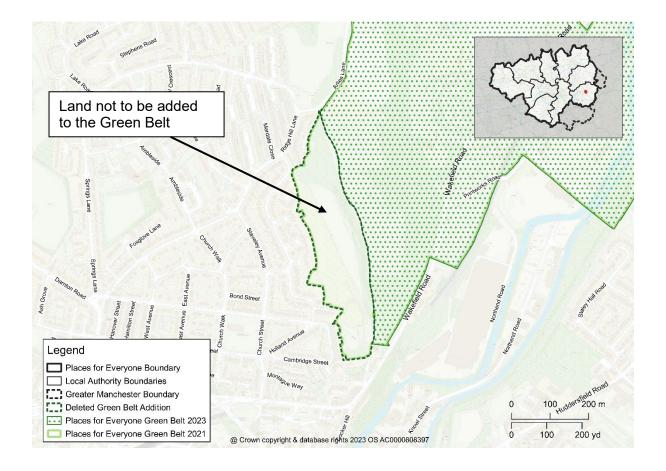
Map PMC31 GBA27 West Salford Greenway Delete Green Belt Addition GBA27 from the policies map and amend the Green Belt boundary accordingly



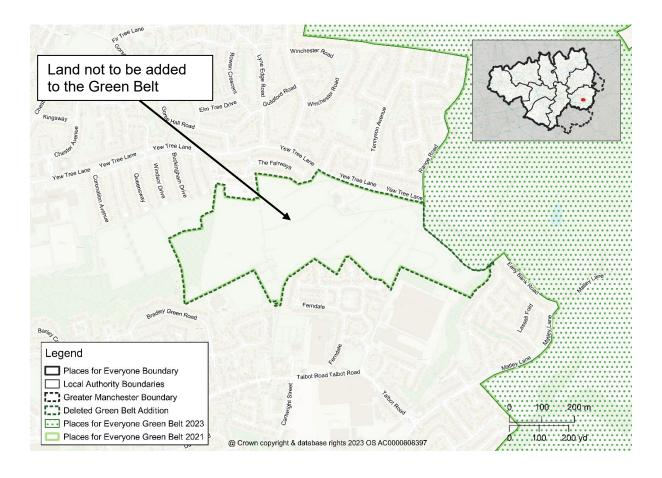
Map PMC32 GBA30 Blackleach Country Park Delete Green Belt Addition GBA30 from the policies map and amend the Green Belt boundary accordingly



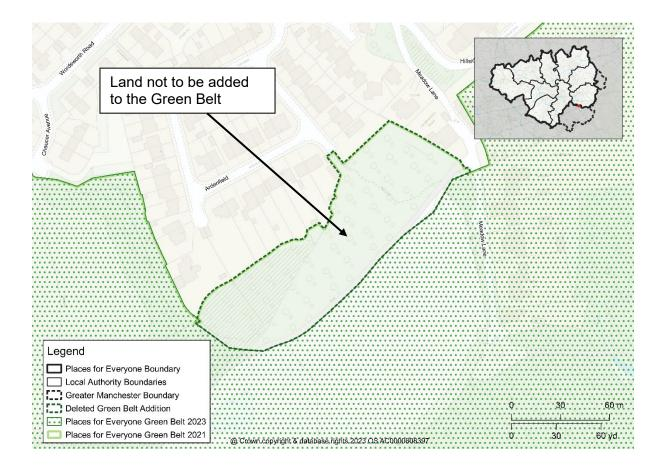
Map PMC33 GBA33 Ridge Hill Lane, Ridge Hill, Stalybridge Delete Green Belt Addition GBA33 from the policies map and amend the Green Belt boundary accordingly



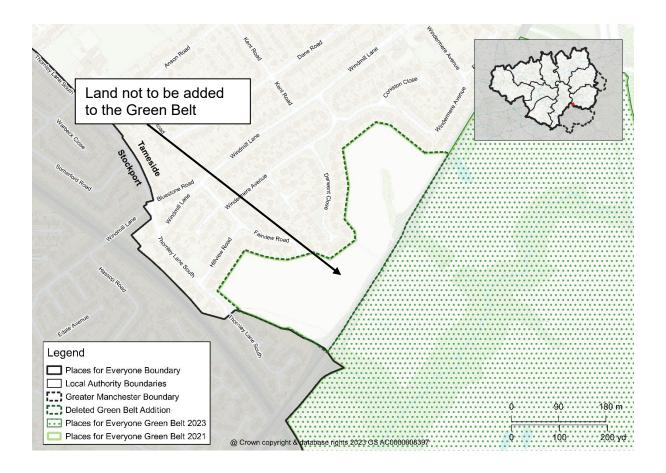
Map PMC34
GBA36 Yew Tree Land, Dukinfield
Delete Green Belt Addition GBA36 from the policies map and amend the Green Belt boundary accordingly



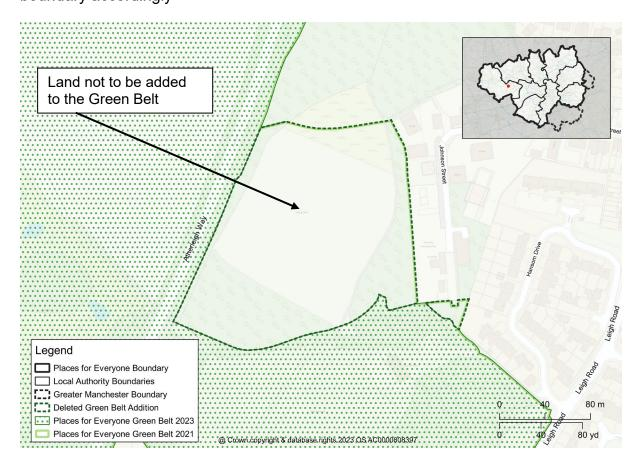
Map PMC35 GBA38 Ardenfield, Haughton Green, Denton Delete Green Belt Addition GBA38 from the policies map and amend the Green Belt boundary accordingly



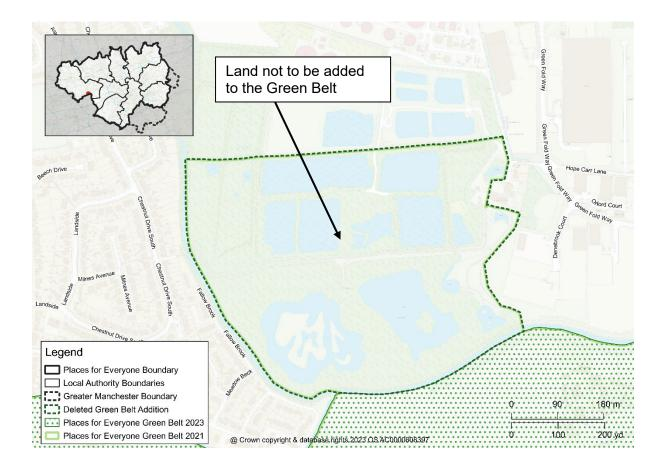
Map PMC36 GBA42 Horses Field, Danebank, Denton Delete Green Belt Addition GBA42 from the policies map and amend the Green Belt boundary accordingly



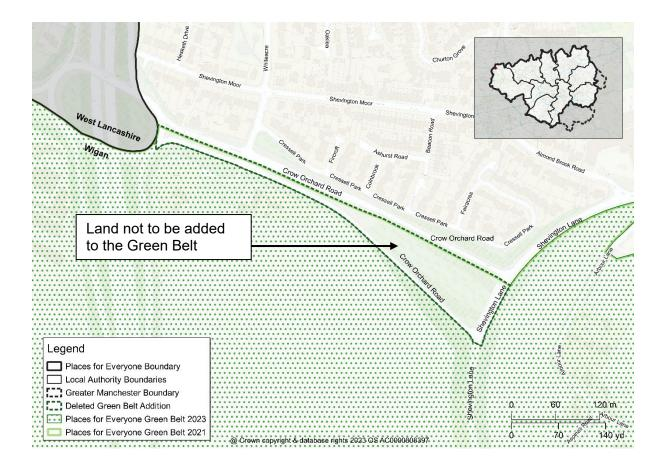
Map PMC37 GBA45 Pennington FC Pitches, Howe Bridge, Atherton Delete Green Belt Addition GBA45 from the policies map and amend the Green Belt boundary accordingly



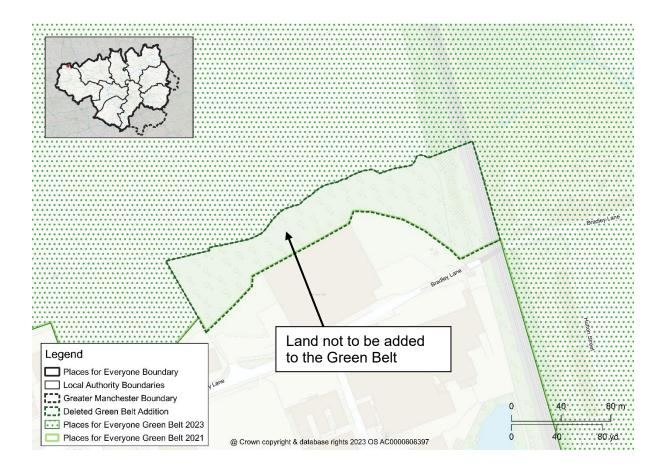
Map PMC38
GBA46 Hope Carr Nature Reserve, Leigh
Delete Green Belt Addition GBA46 from the policies map and amend the Green Belt
boundary accordingly



Map PMC39
GBA47 Crow Orchard Road, Standish
Delete Green Belt Addition GBA47 from the policies map and amend the Green Belt boundary accordingly



Map PMC40 GBA48 North Bradley Lane, Standish Delete Green Belt Addition GBA48 from the policies map and amend the Green Belt boundary accordingly



Map PMC41 GBA49 Coppull Lane, Wigan Delete Green Belt Addition GBA49 from the policies map and amend the Green Belt boundary accordingly

